#### ROADMAP - INTRODUCTION



#### Initial draft programme overview roadmap

NOTE: This is currently an indicative programme for internal project management purposes with dates subject to change. At this stage parties external to WCC should contact the programme team for more detailed clarification if needed.

#### ROADMAP - INDICATIVE OVERVIEW

A high level overview of:

- 1. DELIVERY STRATEGY
- 2. FUNDING
- 3. PUBLIC REALM
- 4. TRANSPORTATION
- 5. MEANWHILE USES
- 6. STAKEHOLDERS

Ref. Cabinet report outline delivery strategy September 2018.

ROADMAP- PROJECT WORKSTREAMS DETAIL

The Project Workstreams add further detail on:

- 1. DELIVERY STRATEGY
- 4. TRANSPORTATION
- 5. MEANWHILE USES
- 6. STAKEHOLDERS
- 7. MUSEUM

Further details for:

2. Funding

Page 2

3. Public Realm

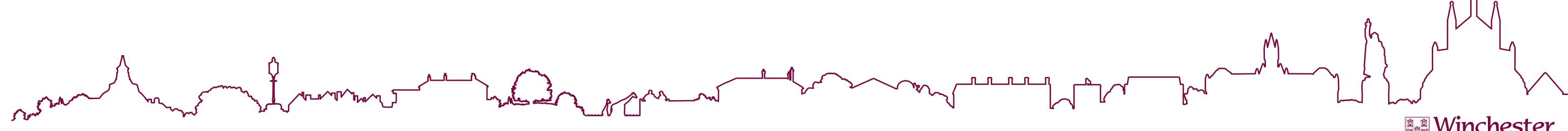
will come at a later date

ROADMAP- SITE PLAN JAN 19

Site Plan January 2019

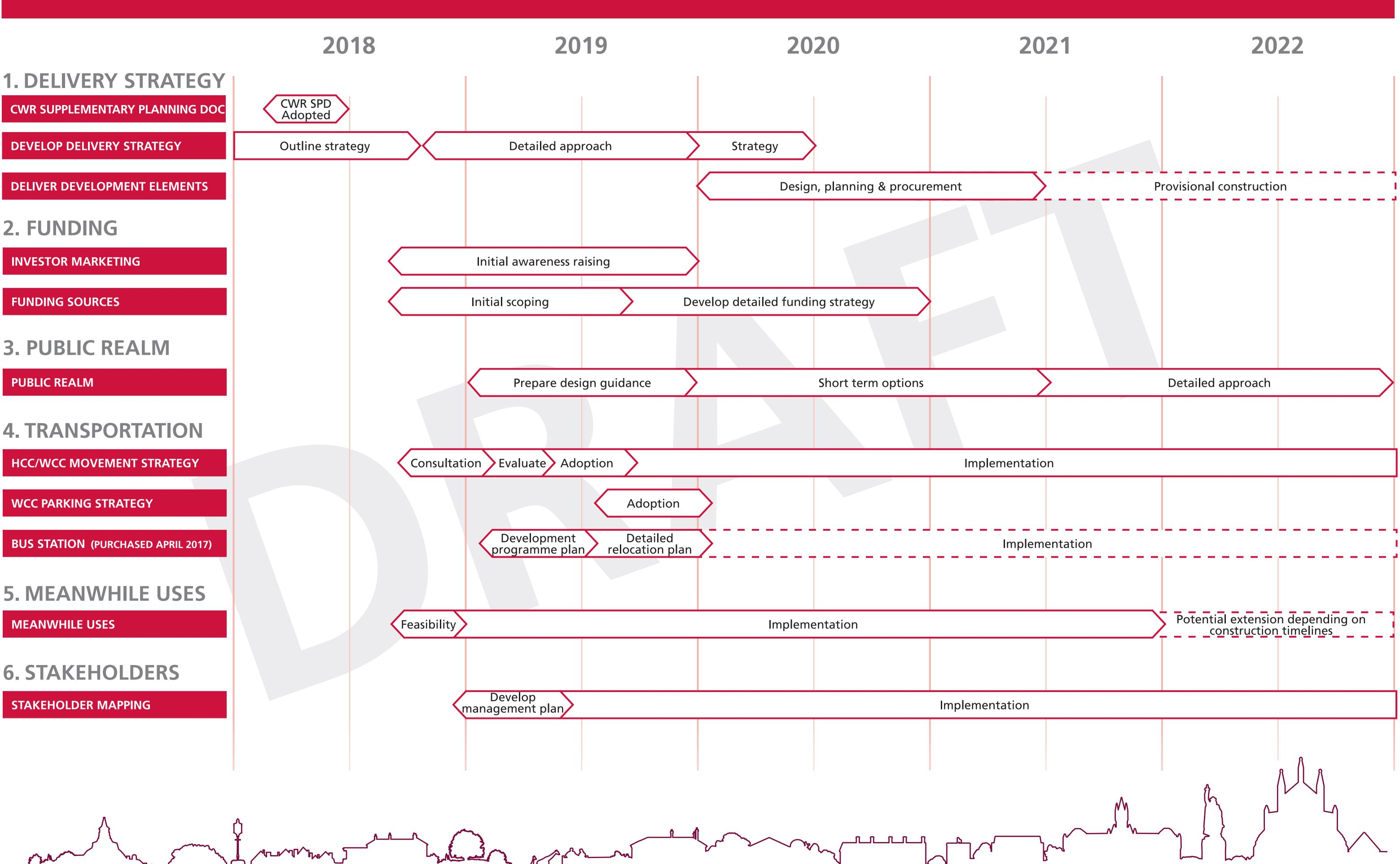
Page 3

Page 4



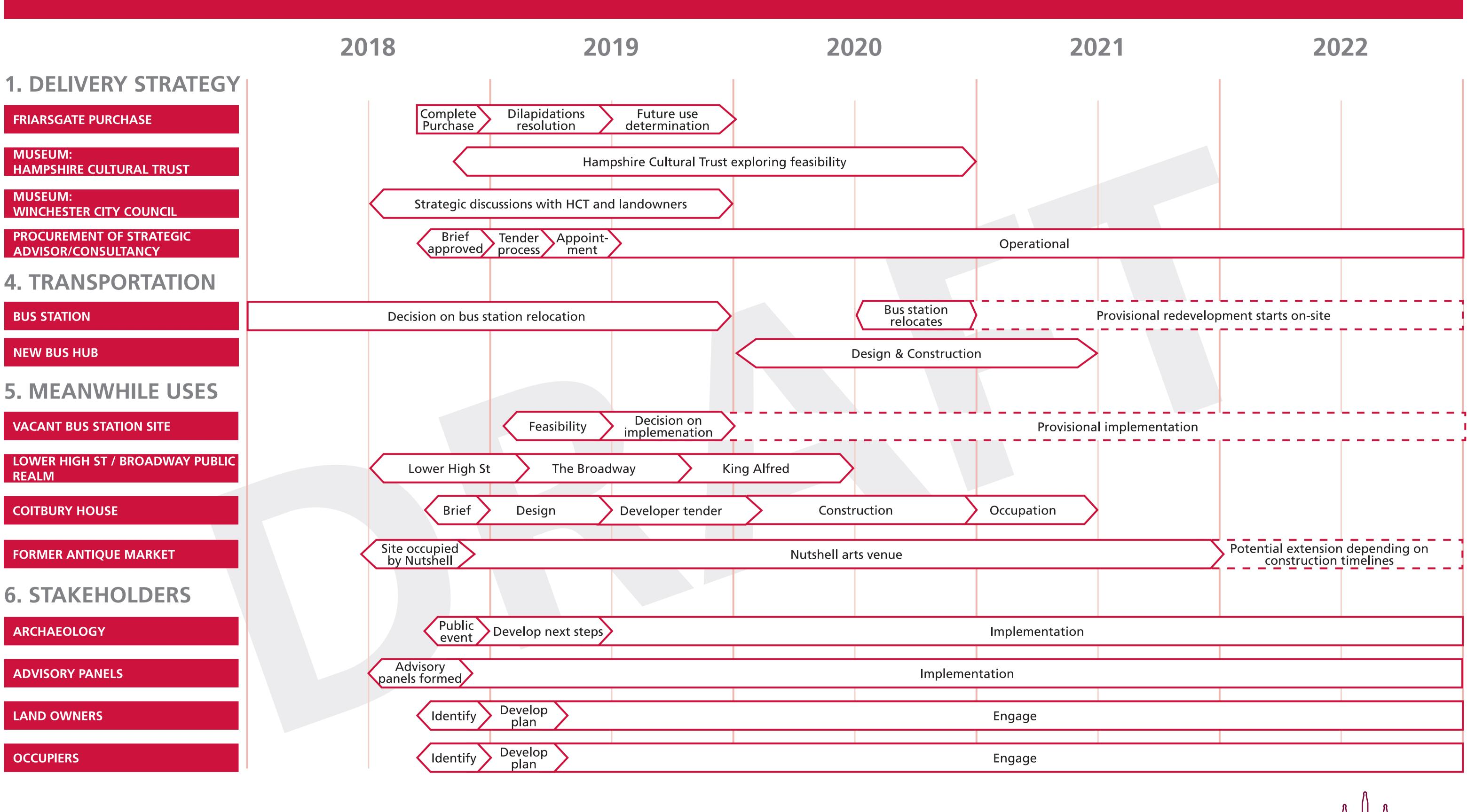
### ROADMAP - INDICATIVE OVERVIEW






#### ROADMAP - PROJECT WORKSTREAMS DETAIL







## ROADMAP - SITE PLAN JAN 19

# CENTRAL WINCHESTER REGENERATION



- 1 Public Realm Improvements:
  - 1 Lower High St
  - **1**b Broadway
  - 16 King Alfred
- Coitbury House
- Antiques Market
- 4 Kings Walk
- **Bus Station:** 
  - 5a Bus Station
  - **5b** Vacant Bus Station Site
- 6 Middle Brook Street Car Park
- 7 Friarsgate Medical Centre
- 8 St Clements Surgery
- 9 Woolstaplers' Hall
- 10 The Brooks